RDU 286 Property

Chris Snow, Parks, Recreation and Open Space **Director**



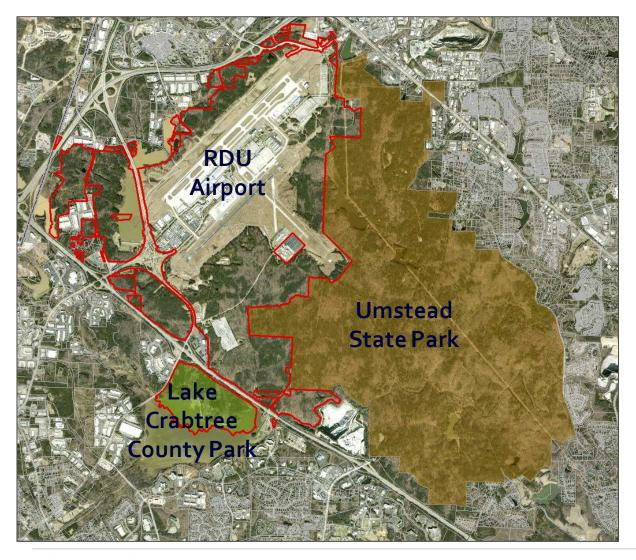








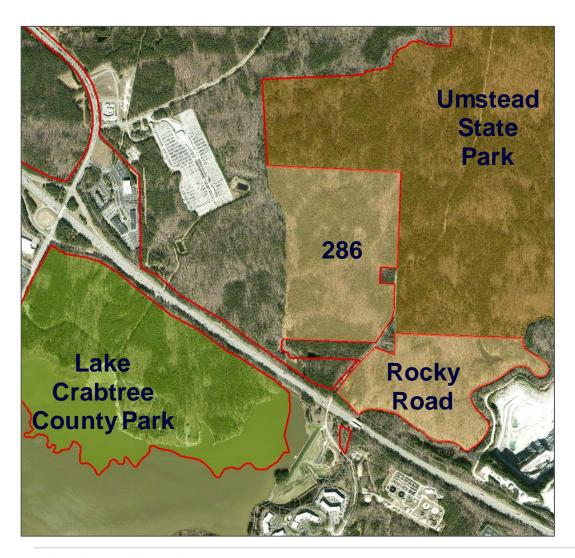
RDU Vision 2040 Master Plan

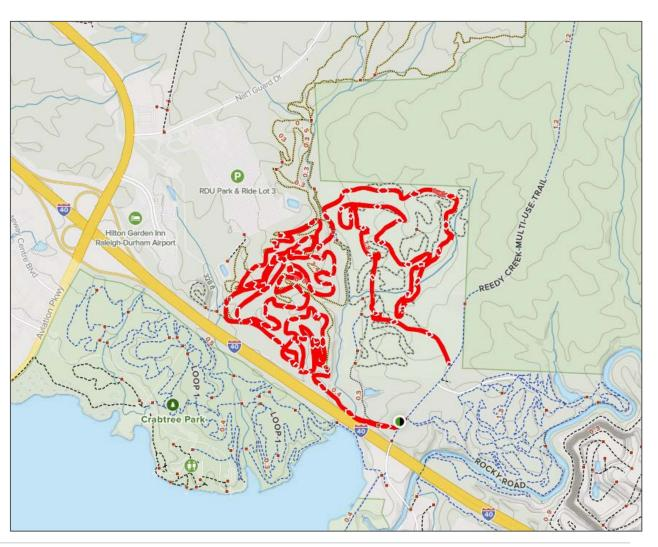


Raleigh-Durham Airport

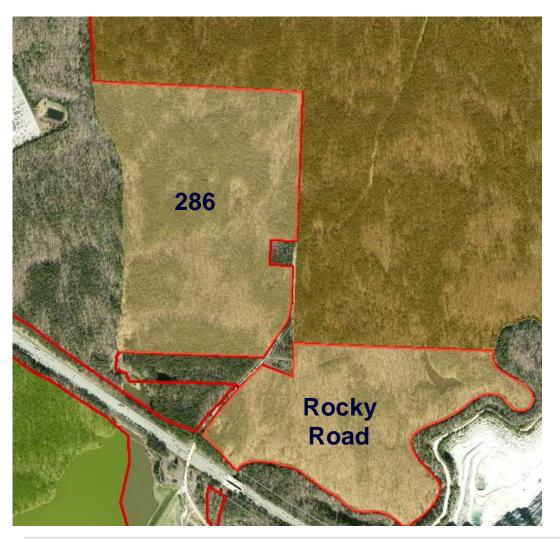
- 2017 RDU's 25-year master plan = Vision 2040 is approved after a two-year public process.
- Vision 2040 = long-range roadmap to follow when making decisions about major campus construction projects.
- Generate revenue off non-aeronautical lands.

RDU Property known as 286 & Rocky Road





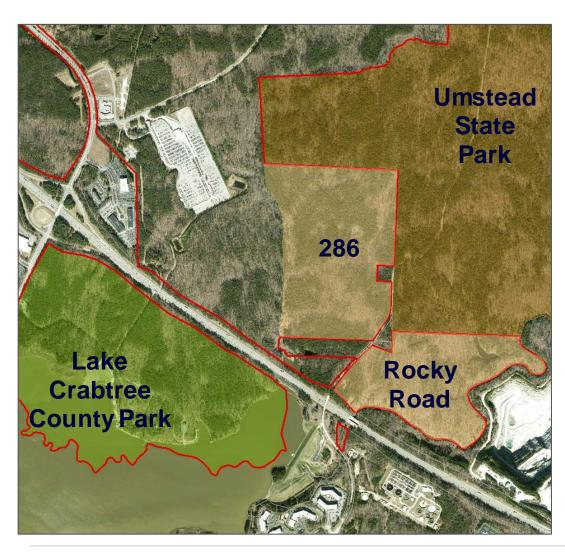
RDU Vision 2040 Master Plan



286 & Rocky Road

- Subject of a 2017 Request for Proposals (RFP) by the Airport for use
- County submitted a proposal for the property known as 286
- Supported the sale of Rocky Road to the State for inclusion into Umstead State Park
- County was the only proposal for 286
- Wake Stone submitted a proposal for Rocky Road
- The Board of Commissioners authorized staff to negotiate a lease for 286 when legal action was taken to stop the quarry expansion on Rocky Road

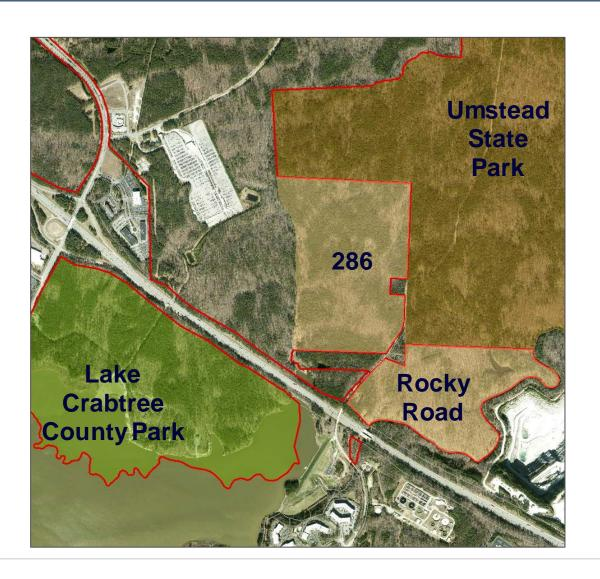
RDU Vision 2040 Master Plan



Currently

 No lease negotiations between the County and RDU on 286

Moving Forward



WAKE COUNTY