Triangle Bike Way Raleigh RTP / Durham

Transit Committee October 8, 2018





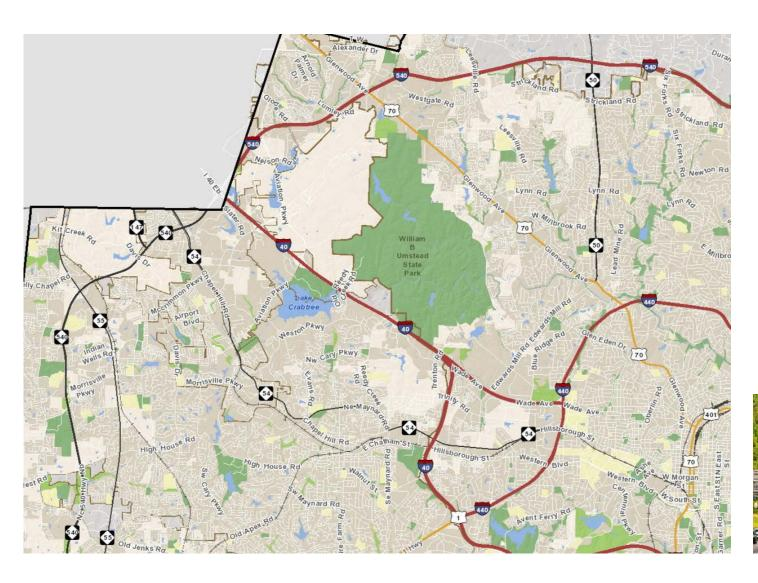








I-40 Corridor

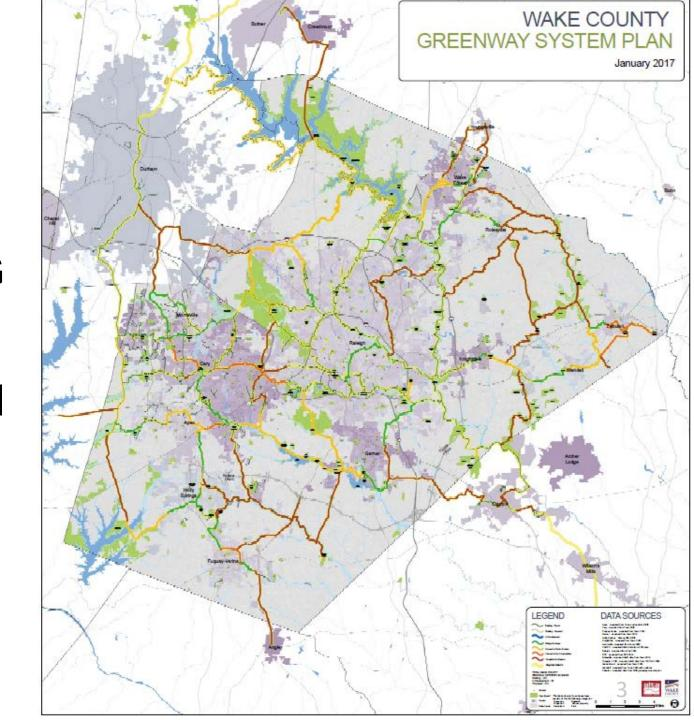


- The most congested corridor in our region
- Wake Transit Plan
 - Additional lanes
 - Managed lanes
 - Improved regional bus service



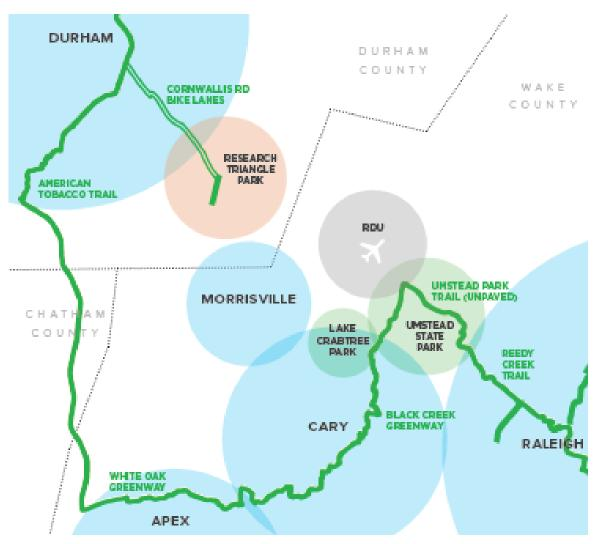
Wake County Greenway System Plan

- Dec 2016 Triangle J COG
- Evaluate routes
- Move forward as a regional priority
 - Short-term
 - Long-term



Regional Connectivity


Triangle Bikeway Map 1: Regional Context

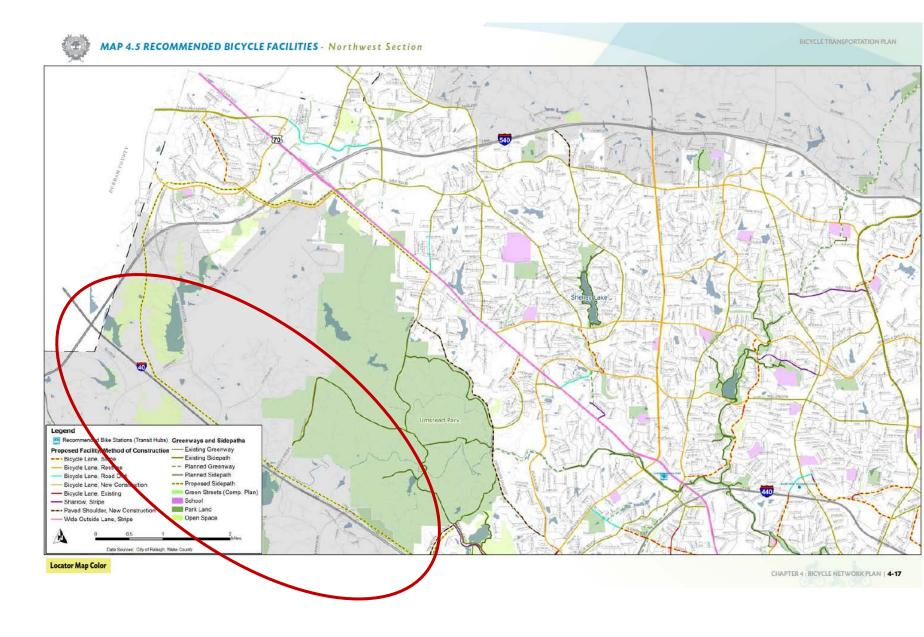


Triangle Bikeway Map 2: Bikeway Context



Raleigh Comprehensive Bicycle Transportation Plan (2009) Proposed "Sidepath" along I-40

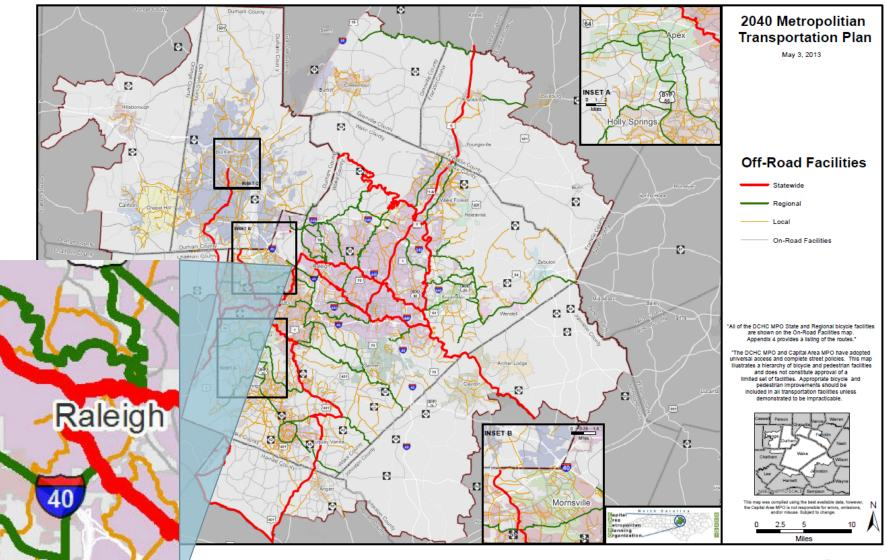


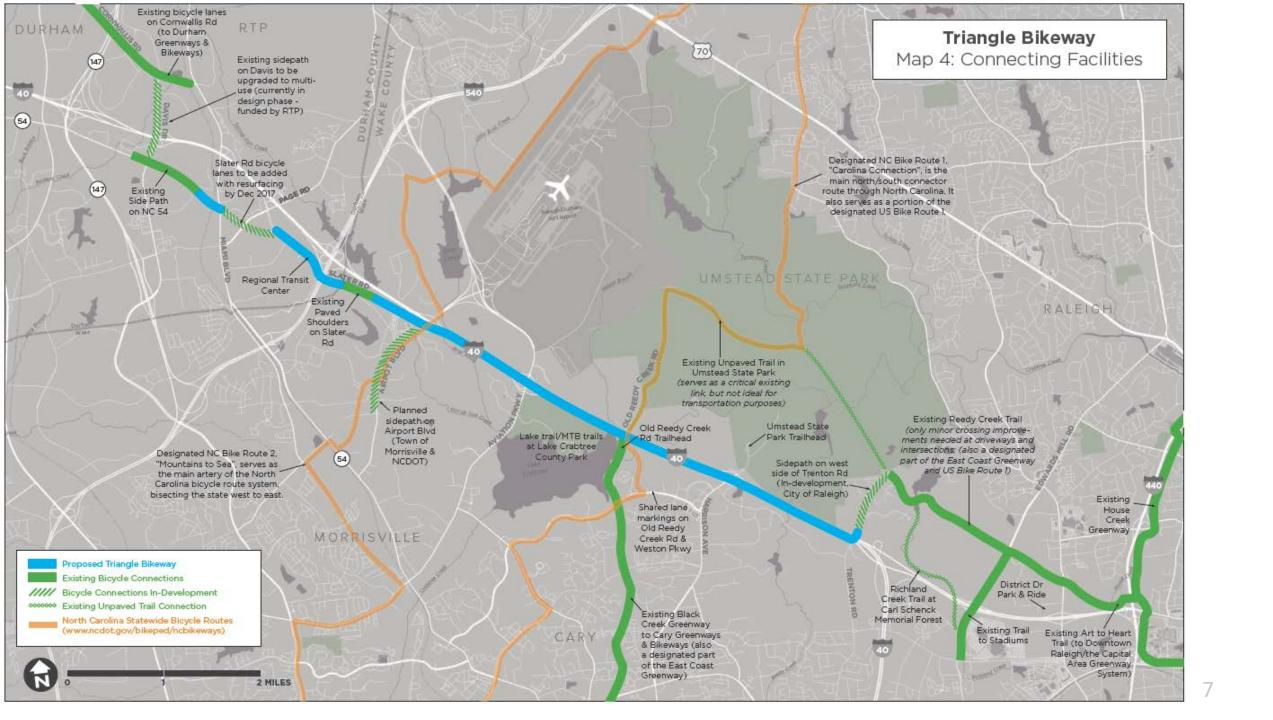


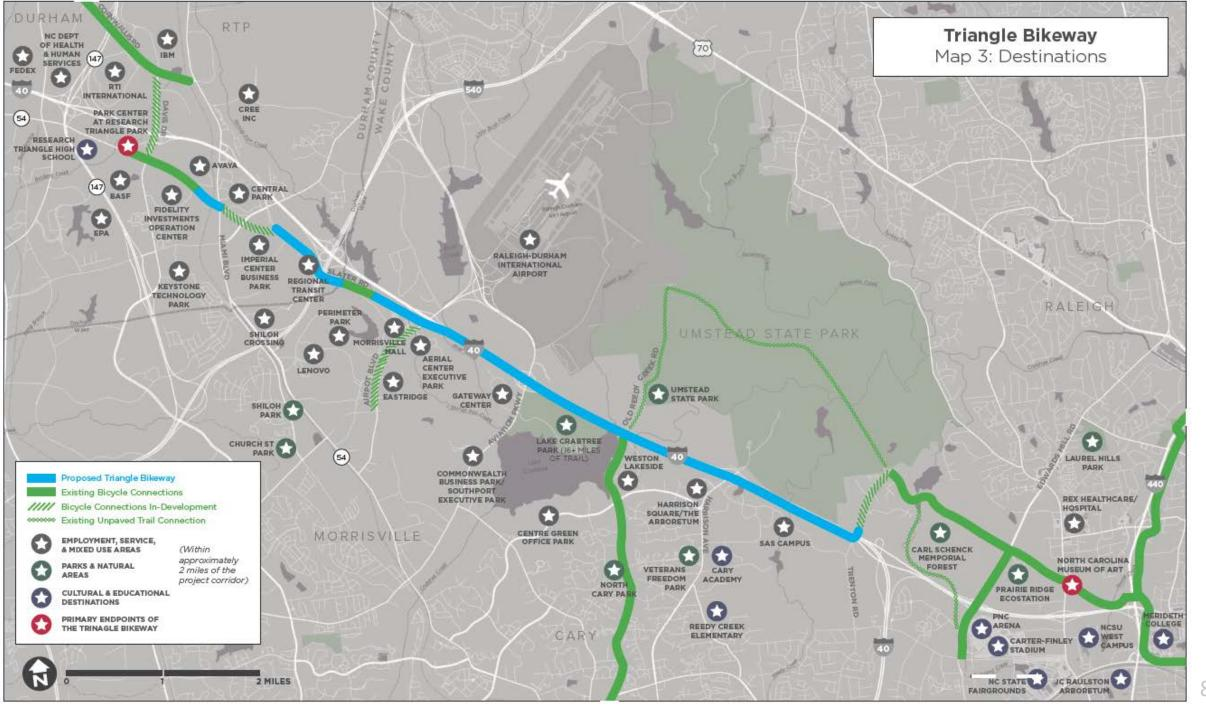
CAMPO 2040 MTP

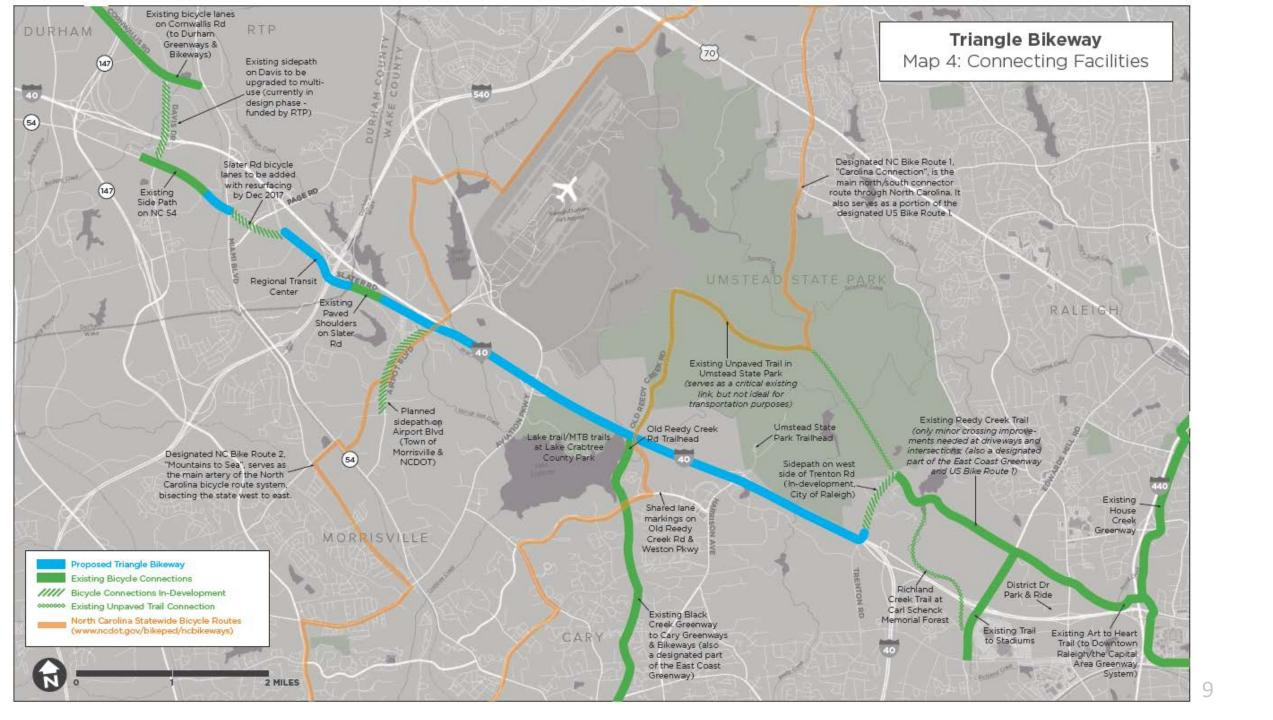
"Regional Off Road Facility" along I-40

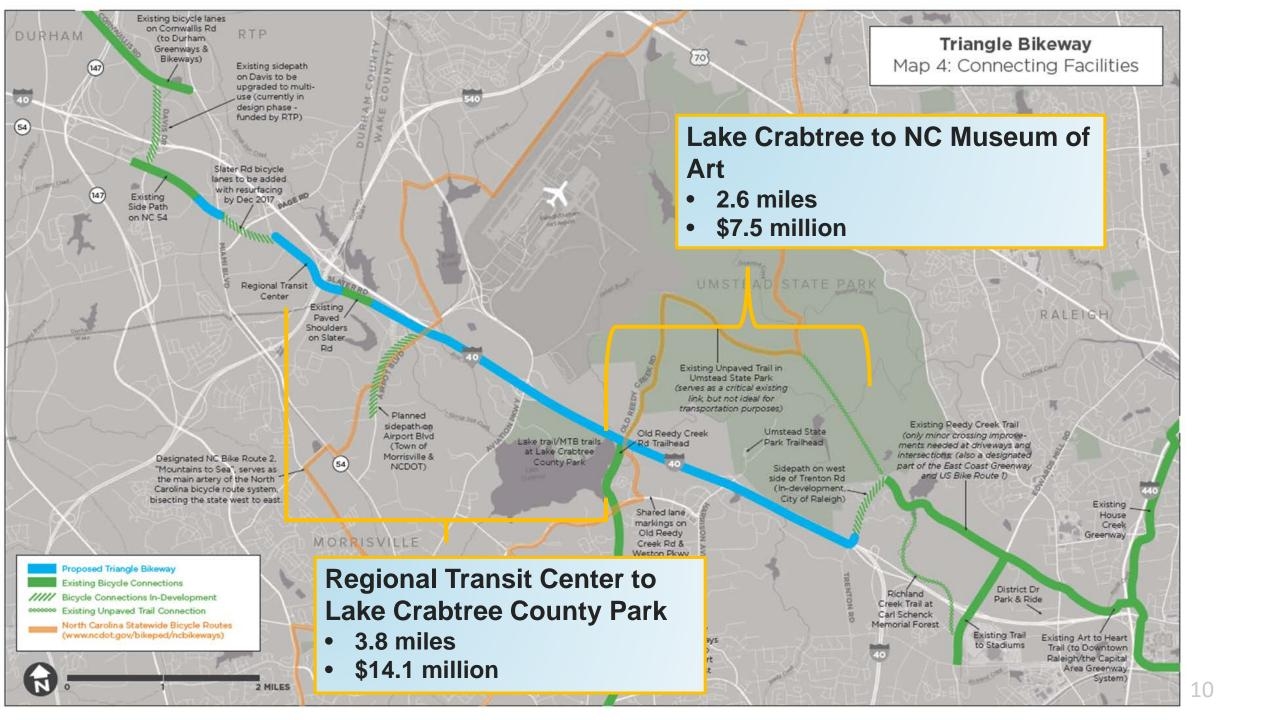
Morrisville











Funding Efforts

- Locally Administered Projects Program (LAPP)
- Strategic Transportation Prioritization (SPOT)
 - o CAMPO minimum 80% / 20% local match
 - Very competitive projects with design as a single component do not score as well
- Unsuccessful with either request

WAKE COUNTY

Today's Discussion

 Does the Transit Committee wish to discuss this topic with the full Board?

WAKE COUNTY