Northern Wake Station 5



Joseph Vindigni

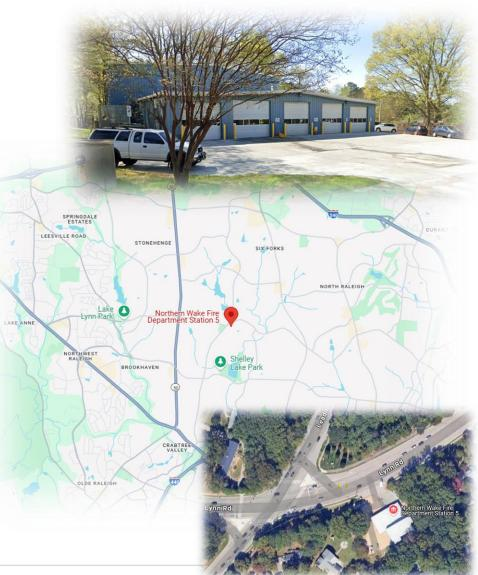
April 10, 2025

@wakegov 🚯 🎔 🛅 🔘

wake.gov

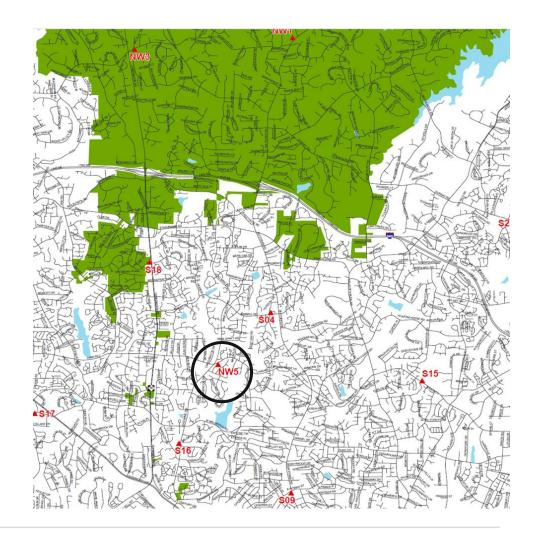
Northern Wake Fire Station 5

- Located at: 1431 Lynn Road near Lead Mine Rd
- **Owned By:** County of Wake
- Fire Apparatus: Northern Wake Engine 51
- Current Fire Staffing: Not Staffed
- **EMS Apparatus:** EMS 41, 45, 48, 84, 905, D4



Northern Wake Fire Station 5

- Built in 1974 to reduce response times to emergencies and lower insurance premiums.
 - Former Bay Leaf 3, and former Six Forks FD station, which merged with BLFD in 2002
- Since 1974 the City of Raleigh has annexed much of this area and continues to annex properties even today.



Wake County Station Studies

1994 - TriData Study

 Annexations have and will continue to change the shape, size, demographics, and tax bases of many of the fire districts.

2003 TriData Study

Recommends to close this station and continue to utilize as an EMS station

2021 – Wake County Station Optimization Study – ITRE Study

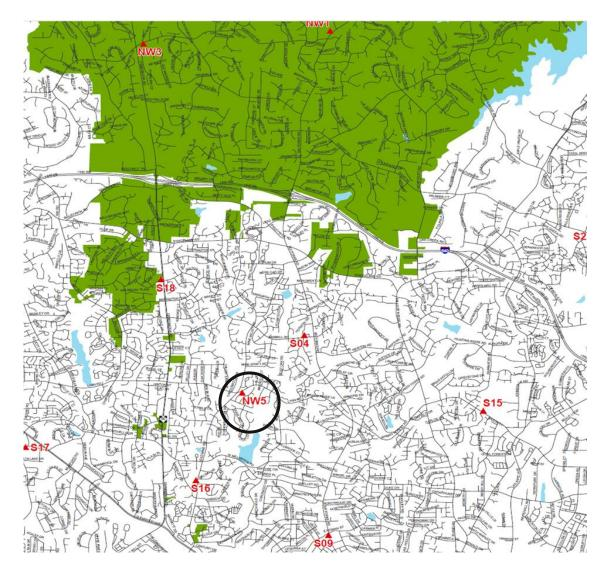
• Recommended closing this station due to lack of efficiency





Northern Wake Fire Station 5

- To maintain fire insurance rating, parcels need to have a county fire station within 5 miles.
 - The closing of Fire Station 5 would create 27 total parcels over 5 miles from a Northern Wake Fire Station.



Call Volume for the 27 Parcels

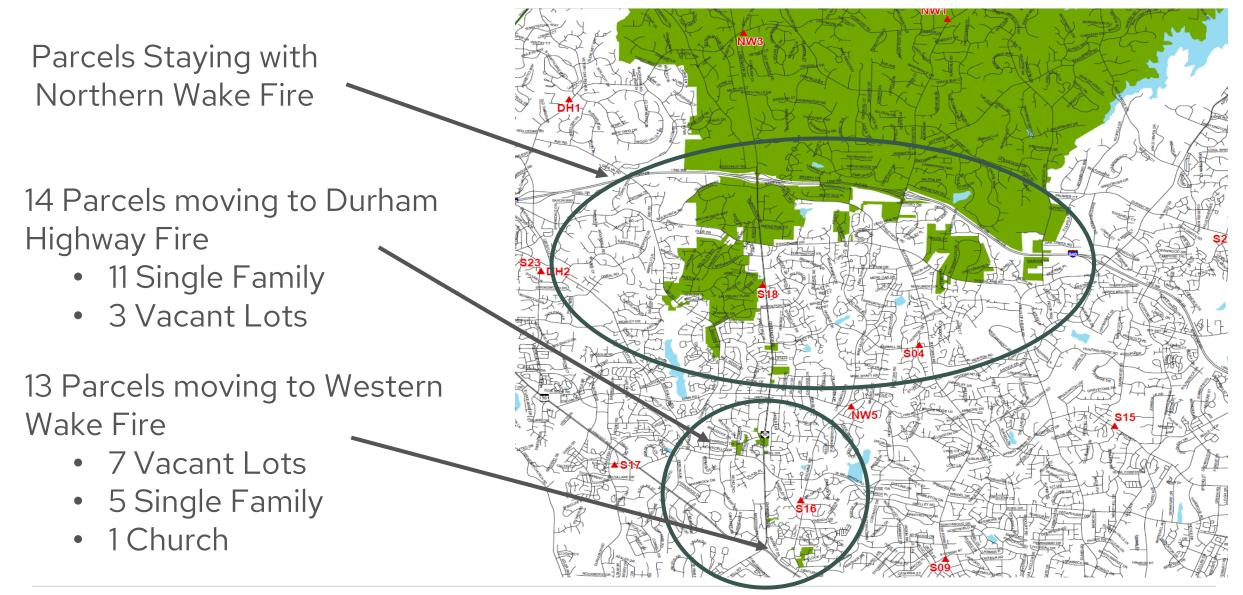
• Since May of 2019 (6 years)

- 13 total calls for service
- All of which were handled by some combination of units from:
 - Durham Highway FD
 - Western Wake FD
 - Raleigh FD
- Not because NWFD wasn't able to respond – but because other units were closer.

| Incident | Units | Problem |
|----------|---|--------------------------|
| 22- | | |
| 0004930 | EMS67, RFE16, WWSQ191 | Chest Pain 10C3 |
| 20- | | |
| 0021162 | DHP162, DHP172, DIST4, EMS41, RFE16 | Diabetic 13A1 |
| 20- | | |
| 0022474 | DHP162, DHP172, EMS40, RFE16 | Diabetic 13C1 |
| 20- | | |
| 0065539 | CFE1, CFLAD1, DHP162, DHP174, RFE16, RFL3 | Fire Alarm |
| 21- | | |
| 0110446 | DHP162, DHP174, DIST4, EMS40, RFE16 | Breathing Problems 6D2 |
| 25- | DIST4, MEDIC12, MEDIC40, NWBATT1*, RFE16, | Overdose/Poisoning |
| 0002198 | WWSQ191 | 23D1A |
| 23- | | Unconscious/Fainting |
| 0071886 | EMS48, RFE16 | 31B9 |
| 24- | | |
| 0219780 | MEDIC67, RFL6, WWSQ191 | Medical Alarm Activation |
| 22- | | |
| 0163388 | EMS79, RFE16, WWSQ191 | Sick Person 26D1 |
| 23- | | |
| 0101728 | EMS21, RFE16, WWSQ191 | Allergic Reaction PD 2B8 |
| 23- | | |
| 0221487 | RFE16, WWB299, WWSQ191 | Tree Down |
| 24- | | |
| 0221392 | RFE16, WWSQ191 | Outside Fire |
| 25- | | |
| 0010844 | RFE16, WWSQ191 | Outside Fire |

*Cancelled prior to arrival

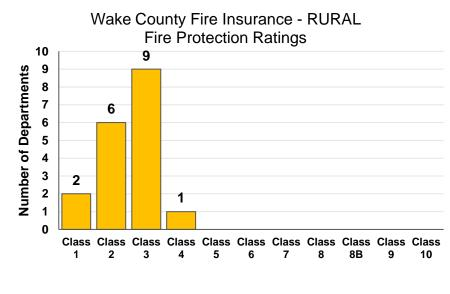
Northern Wake Fire Station 5 - 27 Parcels Redistricted



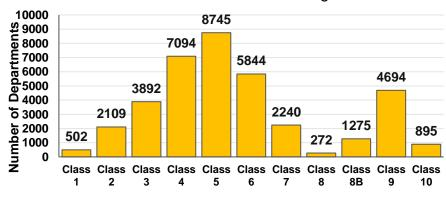
What the ISO grade change?

- All 27 parcels will go from an ISO grade 3 (Northern Wake FD) to:
 - ISO grade 2 Durham Highway FD
 - ISO grade 2 Western Wake FD



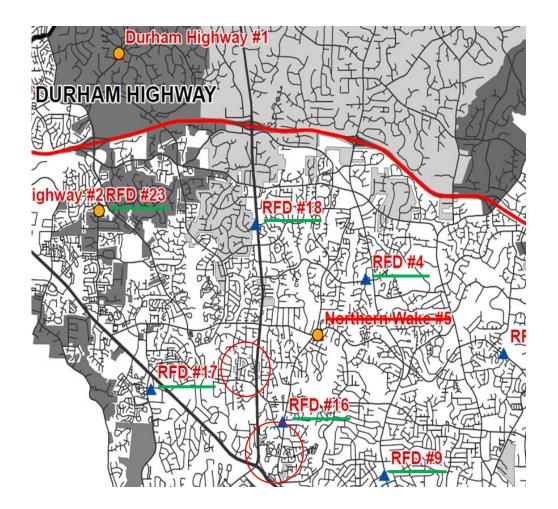


Nationwide Distribution of ISO Fire Protection Ratings



What will be the impacts of this Redistricting?

- No impacts on service delivery
 - CAD will send the closest Raleigh FD unit based on the response rules.
- E51 will be utilized at another
 Northern Wake Fire Station or
 utilized for the new station.



Next Steps



- Met with Northern Wake Board of Directors on March 17, 2025
- Met with Durham Highway Fire and Western Wake Fire on April 3, 2025
- Will be mailing information to all 27 parcels that will be changing to either Durham Highway or Western Wake Fire Districts
- Provide a website and contact for additional information.
- Will need NC Department of Insurance and Wake County Board of Commissioner Approval
- Implementation around July-August 2025



WAKE.GOV